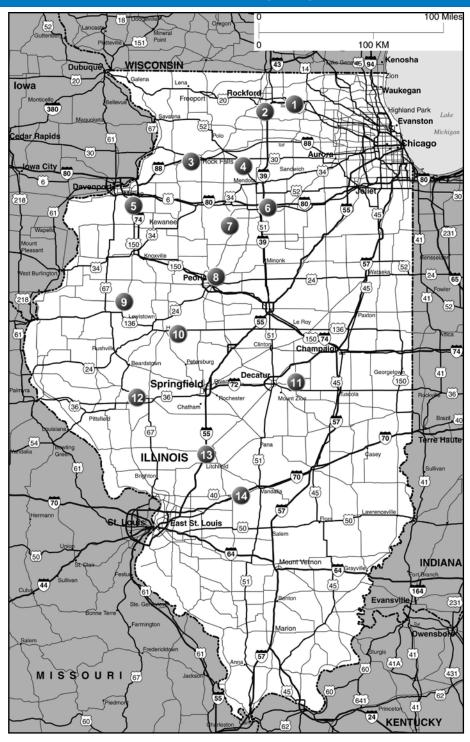
ILLINOIS



1	Belvidere Pine Country, An Encore Resort	PG. 130	8	Peoria Millpoint Park	PG. 131
1.2	Garden Prairie Paradise Camping Resort	PG. 130	9	Bushnell Timberview Lakes Campground +	PG. 130
2	Rockford Blackhawk Valley Campground △	PG. 131	10	Topeka Evening Star Camping Resort △	PG. 132
3	Sterling Crow Valley Campground	PG. 132	11	Cerro Gordo Tom & Carol's RV Park	PG. 130
4	Amboy O' Connell's Yogi Bear RV Resort, An Encore Resort	PG. 130	12	Chapin Buena Vista Farms, Inc	PG. 130
5	Orion Hillcrest Event Center	PG. 131	13	Litchfield Kamper Kompanion RV Park	PG. 131
6	Utica Hickory Hollow	PG. 132	14	Mulberry Grove Timber Trails Campground	PG. 131
7	Putnam Condit's Ranch △	PG. 131			

ALSO OFFERS: \triangle = 50% OFF TENT RATE, + = RENTAL ACCOMMODATIONS (CABINS, HOTEL ROOMS, ETC) DISCOUNTS - SEE PGS 389-401

O' CONNELL'S YOGI BEAR RV RESORT, AN ENCORE RESORT

970 Green Wing Rd, Amboy IL 61310 **GPS:** 41.723521, -89.265778

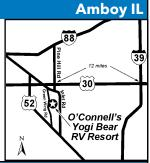
P: (888) 318-1243 W: www.rvonthego.com

RV: \$41-62* PA: \$20.50-31*

1: 668 Sites. FHU can accomm large rigs. W/E can accomm small camping unit up to 25'. Golf cart rental, 3 Heated Pools, Kids Pool, 2 Hot Tubs, 3 Playgrounds, Fax Service, RV Supplies, Banquet/Meeting Facilities, Bike/Walk Paths, Fitness Trail, Mini Golf, Waterslides, Sand Volleyball, 24 Hour Patrol, 2 Basketball Courts, Bingo/Card Playing, Swimming Beach, Paddle Boat Rentals, Lake Fishing, Gift Shop,

D: (From the N, S, & E) intersection of US30 & I-39: W US 30 approx 12 mi, L at Pine Hill Rd 1 mi, R on Inlet Rd 0.8 mi, Lon Green Wing Rd 1.4 mi to resort. From the W: I-88 E toward Sterling/ Rock Falls, Ex 44 for US 30 E to Joliet, approx 17 mi turn slight R at Inlet Rd 1.9 mi, R at Green Wing Rd 1.4 mi to resort.

FHU PHU AMP AMP AMP AMP AMP AMP AMP AMP AND AMP AND AMP AND AMP AMP AND AMP AN PA not valid during special events/holidays. PA valid on Standard Sites only. PA can't be combined w/any other OOL HOT ROOM FOR A CAPITY OF A



PINE COUNTRY, AN ENCORE RESORT

5710 Shattuck Rd, Belvidere IL 61008 **GPS:** 42.238526, -88.778354

P: (888) 318-1243 W: www.rvonthego.com RV: \$36* PA: \$18*

1: 127 total RV sites. Can accommodate RVs up to 40'. Back in and gravel surface. Coin-op laundry, fax service, RV storage, beautiful landscaping, fishing lake, nature walk, picnic area, recreation center, bird watching, kids activities, video game center, bingo/card playing, planned activities, arts & crafts, and much more!

D: From the West: Take Genoa Rd Belvidere Exit off of 1 90. Go to 2/10 of mile to Rt 20. Turn east (right turn) go 1.8 miles to the second light. (Shattuck Rd). Turn right and go 0.3 miles. Turn left, go 0.3 miles, Pine Country is on your left. From the East: Take the Genoa Rd Belvidere Exit off of 190. (Same as above.) 46 miles west of Des Plaines.

N: Reservations required. Must call (888) 318-1243 for reservations. PA is valid Sun-Thurs. PA discount is not valid during July & August, and during special events and holidays. PA is valid on Standard Sites only and cannot be combined with any other discounts. *Daily rates subject to change without notification. \$3.00 additional charge per



TIMBERVIEW LAKES CAMPGROUND

BACK FHU PHU 30 DUMP () FIF WD BBQ (POOL

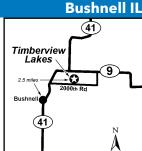
CLUB A CLUB CE CE CE CE

23200 N. 2000th Rd, Bushnell IL 61422 **GPS:** 40.56987, -90.46185

P: (309) 772-3609 E: entlc1@comcast.net RV: \$30* PA: \$15* 1: 64 total RV sites, pull-thrus available (\$), can accommodate RVs up to 44'. Park offers phone hookups, swimming, and more!

D: Located 2 miles from Bushnell and 18 miles from Macomb. North of Bushnell one mile on Rt. 9 & Rt. 41 to sign (2000th Rd.), go east 1 1/2 miles.

N: Passport America discount is valid for an unlimited stay. Limited availability on holiday weekends, please call ahead to check availability. No reservations on holidays. *\$2.50 additional for A/C, electric PULL BACK FHU PHU AMP AMP DUIP W I heat, and 50 amp service. \$4.00 additional charge for pull throughs.



TOM & CAROL'S RV PARK

313 W. Franklin Street, Cerro Gordo IL 61818 **GPS:** 39.88709, -88.735543

P: (217) 454-2585 E: rv_hyde@yahoo.com RV: \$24 PA: \$12

1: 6 total RV sites, can accommodate RVs up to 40 ft. Weekly and monthly rates available.

D: Located 12 miles from Decatur and 31 miles from Champaign. From Decatur: Go east on Highway 105, then north on Highway 105/32. Go west on South Street, then south on Lincoln Street. Go east on Franklin Street for 100 feet and the park is on the right. From Champaign: Go west on I-72 to Exit 166. Go south on Highway 105 to Cerro Gordo. Go west on South Street, then south on Lincoln Street. Go east on Franklin Street for 100 feet and the park is on the right.

N: Park is open April 1st through October 31st. Pets must be picked up after. PA discount is valid for one week per month.

Cerro Gordo II 105 Bement 0 Tom & Carol's **RV** Park 105 To Decatu

BUENA VISTA FARMS, INC

BACK FHU AMP TO SEVER DUNP HIT WD CLUB GAME ROOM IN

1630 Old US Hwy 67, Chapin IL 62628 GPS: 39.758678, -90.332181

P: (217) 243-3290 W: www.buenavistafarms.net E: info@buenavisafarms.net RV: \$46* PA: \$23*

1: 60 total RV sites, can accommodate RV's up to 50ft, picnic tables, beach, ice, dodgeball court, volleyball, biking, stocked lakes for fishing and paddleboating, canoeing and kayaking, nature watching, hiking.

D: From Springfield, IL take I-72 west to US HWY 67 N. Proceed approx. 5 miles to Mt Zion Rd Exit, turn R. Make a Lat stop sign (Old US Hwy 67). Campground will be on your R in 1/2 mile. Campground is located 3 miles NW of Jacksonville, IL on Old US HWY 67. This is the frontage road parallel to US HWY 67.

N: Open April 1st thru October 31st, Check in: 3:00 PM and check-out: 2:00 PM, Campers will be charged for early check-in and late check-out. No RV's older than 15 years old, or in poor condition will be allowed. No tent camping available. Golf carts allowed, no ATV's. Pet friendly. *Rates are for four people per RV site. Additional guest are \$5.00 per child under 13 yrs. old, all others \$10.00 per person.



PARADISE CAMPING RESORT

PULL BACK FHU 20 30 50 DUNP WIFI FIT W/D & W/D &

11122 Station St, Garden Prairie IL 61038 GPS: 42.255128, -88.722798

CLUB GYM (CC C)

P: (877) 462-2671

W: www.paradisecampingresort.com **E:** info@paradisecampingresort.com

RV: \$36 PA: \$18

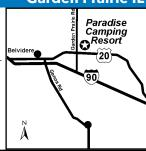
PULL BACK 30 50 F) DUNP WIFI HIT WD W/D TI GAME (CC C)

1: 216 RV sites, can accommodate 45' RV's, water, electricity, gravel & grass pads. Resort offers 3 comfort stations, swimming lake with beach, 2 fishing ponds, Kiswaukee river for tubing & fishing, and more!

D: From west I-90 East to Genoa Rd, exit right at light, 5 miles on U.S. 20 to Garden Prairie Rd. Turn left, and go one block to Station St. then turn right into campground. From east I-90 West to Marengo/Hampshire exit, turn left at light and go 14.3 miles on US 20 to Pleasant Street, turn right into campground. Located: 55 miles West of Chicago and 17 miles East of Rockford.

N: P.A. discount is valid for 3 days. P.A. discount is valid Sunday through Thursday only. P.A. discount is not valid on Friday or Saturdays. P.A. discount is not valid during holiday weekends and special events. Subject to availability.

Garden Prairie II



130

PASSPORT AMERICA

KAMPER KOMPANION RV PARK

18388 E Frontage Rd, Litchfield IL 62056 GPS: 39.275687, -89.638184

P: (217) 324-4747 E: cking@consolidated.net RV: \$34 PA: \$17

1: 28 total RV sites, can accommodate RV's up to 45ft, pavilion, and dog run.

D: Located 8 miles from Litchfield and 30 miles from Springfield. From I-55 take Exit 60, go east 500ft, and turn right onto E Frontage Rd. Park is on the right. Located close to many Route 66 attractions.

N: PA is valid Sunday through Thursday. PA is not valid during holidays. No discounts on tent sites. Park is closed December 1st through February 29th. Long term statys available, inquire within.



PULL BACK FHU 15 20 30 50 WIFI FIF WD

A O A LA CCICE D

TIMBER TRAILS CAMPGROUND

1276 Matts Lane, Mulberry Grove IL 62262 **GPS:** 38.925068, -89.288355 P: (618) 326-8264 W: www.timbertrails.itgo.com

E: rbroad@frontiernet.net RV: \$34* PA: \$17*

1: 162 total RV sites, pull-thrus that are over 100' long, can accommodate any size RV. Free WiFi, 3 fishing lakes, municipal (city) water, easy access in & out, and more!

D: From junction of I-70 (Exit 52) to Maple Street of Mulberry Grove to Route 140 west one mile.

N: Park opens April 1st and closes November 15th. P.A. rates not valid holiday weekends. Tent camping is not available. Cash or Check only. Please clean up after pets. *Rates are for 4 people, \$2.00 for each additional person. Primitive space available for \$5.00 per night - just a place to park. \$3.00 additional charge per night for 50 Amp Service.

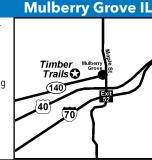
I: 120 total RV sites (40 FHU & 80 W/E), can accomm RV's up to 50ft, clubhouse w/fireplace & large screen TV's,

D: From Chicago, IL: Take I-55 South 42.1 mi. Take exit 250B to merge onto I-80 W toward Iowa 116 mi. Take the

exit onto I-80 W toward Davenport 1.2 mi. Take exit 9 for US-6 0.2 mi. Keep L at the fork, follow signs for Moline

89 ft. Turn Lat US-6 W 1.2 mi. Turn Lat E 400th St/Co Rd 2100 E. Continue to follow blue directional signs 5 mi.

propane, ice, recycling, hiking, playground, nature watching, security cameras, weekly entertainment.



ICE 🗓

HILLCREST EVENT CENTER

PULL FHU 30 50 DUNPWF WI AIR CPOL

16260 E 350th St, Orion IL 61273 **GPS:** 41.386968, -90.36697 P: (309) 755-6550

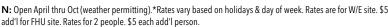
W: www.hillcresteventcenter.com E: info@hillcresteventcenter.com RV: \$30-35* PA: \$15-17.50*

Hillcreat will be on L. From Des Moines, IA: Take I-80 E toward Davenport 159 mi. Take the exit onto I-74 E toward Peoria. Entering Illinois 10.1 mi. Continue onto US-6 E 0.3 mi. Turn L to stay on US-6 E 0.5 mi. Turn R at US-150 E 7.1 mi. Sharp Lat 1800th 2.3 mi. Turn R at E 350th Ave 2.0 mi. Hillcrest will be on R.

BACK FHU PHU AMP AMP DUNP CABLE WIFI * IT & ---



PULL BACK FHU 30 50 WIF HIR S



Orion IL Hillcrest Event Center 0 A N 1600th Ave (150) N 1400th Ave Orion

MILLPOINT PARK

Mill Point Park, Peoria IL 61611 **GPS:** 40.782372, -89.539146 P: (309) 231-9495, (309) 231-6497 W: www.illinoisgocamping.com

E: millpointpark@mchsi.com RV: \$20 PA: \$10

1: 80 total RV sites, can accommodate any size RV. Located on the picturesque Illinois River, offering shaded sites, a private spring fed lake, and much more!

D: Located 5 miles from both Peoria and East Peoria. I-74 - Exit 95 and go east on Rt. 116 for five miles, and then exit north on Rt. 26. Go 3.4 miles to Millpoint Road, go west 7/10 mile to campground entrance.

N: Mailing address: 310 Ash Lane, East Peoria, IL 61611 *Rates are for two people, \$2.00 for each additional person. Additional charge for electricity.

Peoria IL 26 Millpoint Park **Putnam IL**

CONDIT'S RANCH

☆ 🏂 🛴 CC

7597 Log Cabin Rd, Putnam IL 61560 **GPS:** 41.21423, -89.40226

P: (815) 437-2226 W: www.condits-ranch.com E: conditsranch@yahoo.com

RV: \$35-37* PA: \$17.50-18.50* TENT: \$24* PA: \$12*

1: 40 total RV sites, large clean grass lots, open and shaded, can accommodate RVs up to 60ft. Park offers four 1 acre stocked lakes with shoreline fishing, swimming lake with sandy beach & playground, rec barn, forest & prairie to explore, and much more! Seasonal lots available.

D: Located 2 miles from Putnam and 10 miles from Henry. Do not use GPS System. Exit south from I-80 on Exit 61 (I-180) to Junction 29. South on 29 two miles. Watch for camping sign, turn West, up Log cabin Hill Rd. Or take Rt. 29 North, 7 miles North of Henry, 2 miles North of Putnam. Watch for camping sign. Turn West, up Log Cabin Hill

N: Open April 15th through October 15th. P.A. discount is not valid on holiday weekends. Reservations accepted. *Rates are for two people, \$4.00 for each additional person. Rates are subject to change. 30 Amp: \$35.00, P.A.: \$17.50.50 Amp: \$37.00, P.A.: \$18.50.

1: 140 total RV sites, can accommodate any size RV. Wi-Fi Hotspot. Park offers outdoor pavilion, volleyball,

D: Exit from I-90 on Bypass 20 west Rockford, 6 miles to 251 south 1 1/2 miles to Blackhawk Road. East 1 1/3

miles to Valley Trail Road. FROM THE SOUTH: Take 39 north to Baxter Rd. (Exit 115) turn left on Baxter Rd. and

go 2 1/2 miles to #251. Turn right on #251 and go 1 1/2 miles to Blackhawk Rd. Turn right and go 1 1/2 miles to



BLACKHAWK VALLEY CAMPGROUND

6540 Valley Trail Road, Rockford IL 61109 GPS: 42.184134, -89.046333 P: (815) 874-9767

W: www.blackhawkvalley.com E: blackhawkvalleycampground@gmail.com

RV: \$30-35* PA: \$15-17.50* TENT: \$30-35* PA: \$15-17.50*

N: P.A. discount is valid Sunday through Thursday only. Discount is valid for two nights. Discount is not valid

PULL BACK FHU 20 30 50 UNP 20 WIFI HIT & W/D - INME : CUB - GOLF : CCICE 6

Rockford II 90 **(251)** Blackhawk Valley Campground

during weekends or holidays. Check-in/check-out at noon. No vicious pets. *\$3.00 additional for air condition-

Valley Trail Rd. Turn right and go to the end of the road. Valley Trail dead ends into the campground.

PASSPORT AMERICA

basketball, biking, pool table, nature watching, tubing, mini-golf, pedal carts, and more!

PASSPORT AMERICA - WWW.CAMP4LESS.COM (800) 283-7183 **CROW VALLEY CAMPGROUND** 23807 Moline Rd, Sterling IL 61081 **GPS:** 41.760883, -89.790033 1: Family oriented park with game room and activities for children, etc. Located on the Rock River with terrific fishing! 30 acres with 76 total RV sites (56 seasonal sites), can accommodate RV's up to 40 feet. 1 mi Basketball, pool table. P: (815) 626-5376 W: www.crowvalleycampground.com D: Located 4 miles from Rock Falls and Sterling. From I-88 take Exit 36, go to stop sign, turn left on E: info@crowvalleycampground.com Moline Rd. Travel 1 mile campground is on the left. RV: \$28 PA: \$14 N: Open April 15th thru October 15th. PA is valid Sunday thru Thursday. PA is not valid during weekends BACK PHU 30 500 FOOL and holiday weekends. No discounts on tent sites. We do not recommend large boats here as we are Crow Valley below the damn but about 6 miles away you can access above the damn. Pets welcome. Campground **EVENING STAR CAMPING RESORT** I: Full service facility. We can accommodate any type of camping unit from tents to large motorhomes -23049 US Highway 136, Topeka IL 61567 lots of pull-thrus and easy back-ins. Park also offers: sewer, water, ice, and propane. Planned activities on **GPS:** 40.296832, -89.919645 weekends including: Fire Truck Rides, Hay Rides, Bingo, Kid's Activities, Games, Contests, Potlucks and P: (309) 562-7590 other fun actvities. W: www.eveningstarcamp.com E: contactus@eveningstarcamp.com D: Located 7 miles from Havana, 45 miles from both Peoria and Springfield. From I-55, take Exit #145 RV: \$19-42* PA: \$9.50-21* (McLean) and go 38 miles west on US Hwy 136. From Havana, go 7 miles east on US Hwy. 136. TENT: \$19-38* PA: \$9.50-19* N: P.A. discount is valid April 15th-October 15th. P.A. discount is not valid during holidays or special FHU PHU 15 20 30 50 DUMP events. Cash Only. Pets allowed, but must be leashed and cleaned up after. *3.00 additional for 50 amp service. **HICKORY HOLLOW** I: New Park. 85 total RV sites, can accommodate any size RV. Park offers small hiking trail, cabins, pool 757 N. 3029th Road, Utica IL 61373 tables, and much more! **GPS:** 41.369235, -89.019064 P: (815) 667-4996 D: Located 1 1/2 miles from Utica, approx. 2 1/2 miles to Starved Rock State Park and 3 miles from W: www.hickoryhollowcg.com LaSalle. From I-80: Take Exit 81 (Utica) and go north on Route 178. Follow signs. Then turn west onto E: hichol7@hotmail.com Frontage Road. Go 1/2 mile to Hickory Hollow Campground. Easy on/off access to I-80. Hickory Hollow RV: \$38* PA: \$19* Campground N: P.A. discount is valid for 2 nights max per 7 day period. P.A. discount is not valid during weekends PULL BACK FHU 20 30 50 WIF HI WIF FIRE (Friday & Saturday nights) and holidays. CHECK IN TIME: 1:00 P.M. Pets are allowed. CASH ONLY. *Rates are for two adults. Any additional people will be \$5.00 per person. W/D BBQ A POOL WE CLUB GAME OF A LANGE COMPANY OF A Notes:

Sterling II

30

88

Topeka II

Utica IL

PASSPORT AMERICA 132